
## Criterion 7 7.1.2 Energy Conservation

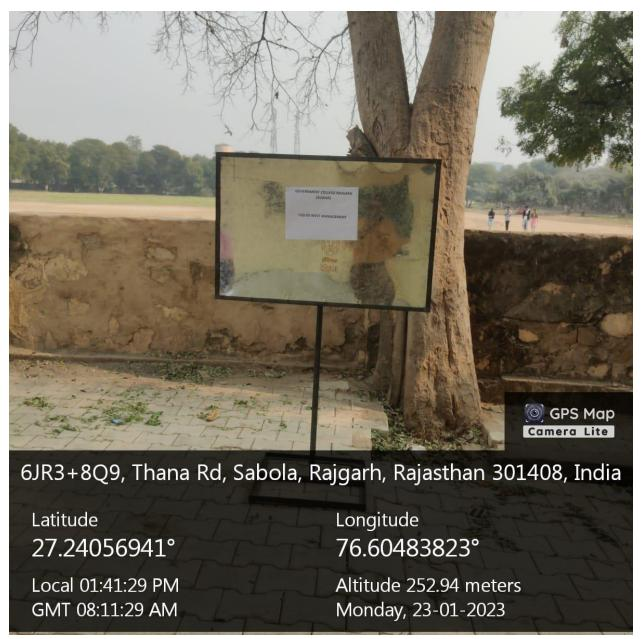




2 West Management1 Solid West Management

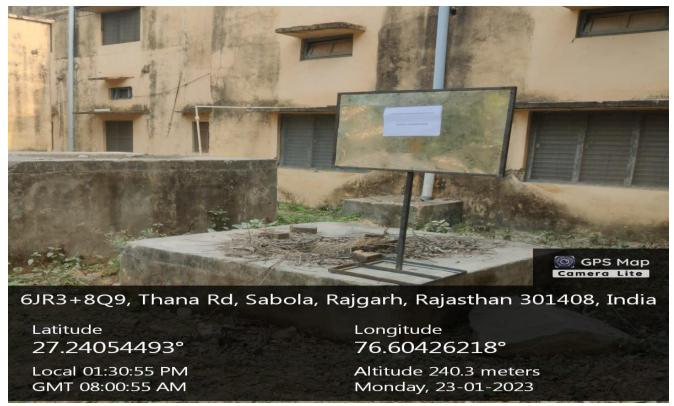


2Liqid West Management



3. Water Conversation

1 Water Harvesting System 1



1 Water Harvesting System 2



3 Run out Water Management



6JR3+8Q9, Thana Rd, Sabola, Rajgarh, Rajasthan 301408, India

Latitude 27.24082158°

Local 01:38:51 PM GMT 08:08:51 AM Longitude 76.60502237°

Altitude 245.06 meters Monday, 23-01-2023

## **Green Compus Intatives**



6JR3+8Q9, Thana Rd, Sabola, Rajgarh, Rajasthan 301408, India

Latitude 27.24106323° Local 01:24:44 PM GMT 07:54:44 AM Longitude 76.60448549° Altitude 247.61 meters Monday, 23-01-2023

(O) GPS Map



27.24107956°

Local 01:25:11 PM

GMT 07:55:11 AM

76.60448867°

Altitude 245.73 meters

Monday, 23-01-2023





